

# India Meteorological Department Earth System Science Organisation (Ministry of Earth Sciences)

### HOURLY UPDATE ON EXTREMELY SEVERE CYCLONIC STORM 'TAUKTAE' OVER EASTCENTRAL ARABIAN SEA

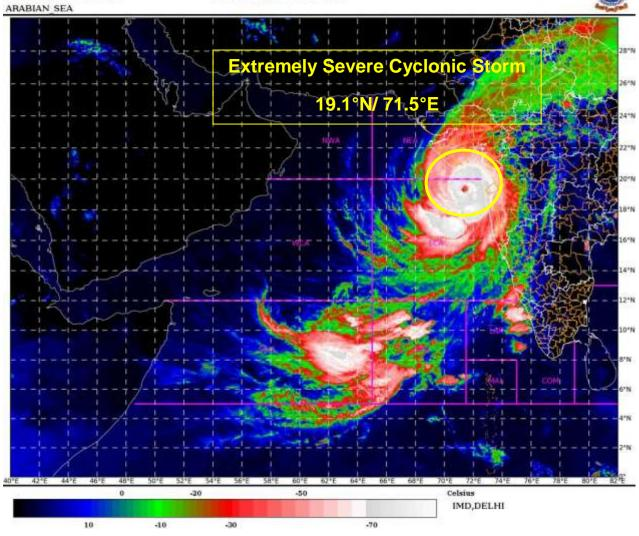
#### **BULLETIN NO. 01**

DATE: 17-05-2021 TIME OF ISSUE: 1130 hrs IST

DATE/TIME (IST) OF	Based on 17-05-2021 (1030 HRS IST)
OBSERVATION	
LOCATION	THE EXTREMELY SEVERE CYCLONIC STORM 'TAUKTAE'
LATITUDE/LONGITUDE	LAY CENTRED AT 1030 HRS IST OF TODAY, THE 17TH May 2021,
	NEAR LAT.19.1°N AND LONG. 71.5°E ABOUT
	140 KM WEST OF MUMBAI (MAHARASHTRA),
	190 SOUTHEAST OF DIU,
PAST MOVEMENT	EXTREMELY SEVERE CYCLONIC STORM 'TAUKTAE' IS MOVING NEARLY NORTHWARDS WITH A SPEED OF 15 KMPH DURING PAST 06 HOURS
FORECAST MOVEMENT,	IT IS LIKELY TO MOVE NORTH-NORTHWESTWARDS AND
INTENSITY AND	CROSS GUJARAT COAST BETWEEN PORBANDAR & MAHUVA (BHAHVNAGAR DISTRICT) EAST OF DIU DURING THE NIGHT
LANDFALL	(2200- 2300 IST) OF 17 <sup>TH</sup> MAY WITH MAXIMUM SUSTAINED
	WIND SPEED OF 155-165 KMPH GUSTING TO 185 KMPH.
FORECAST RAINFALL	LIGHT TO MODERATE RAINFALL AT MOST PLACES WITH
	HEAVY TO VERY HEAVY FALLS AT A FEW PLACES AND
	EXTREMELY HEAVY FALLS AT ISOLATED PLACES VERY LIKELY
	OVER SAURASHTRA, DIU AND ADJOINING GUJARAT REGION
	ON 17 <sup>TH</sup> & HEAVY TO VERY HEAVY FALLS AT A FEW PLACES
	OVER GUJARAT REGION AND HEAVY TO VERY HEAVY FALLS
	AT ISOLATED PLACES OVER SAURASHTRA ON 18 <sup>TH</sup> MAY.
	ISOLATED HEAVY TO VERY HEAVY RAINFALL ALSO LIKELY
	OVER KUTCH DURING THE SAME PERIOD.
FORECAST WIND SPEED	GALE WIND SPEED REACHING 70-80 KMPH GUSTING TO 90
(KMPH)	KMPH IS PREVAILING ALONG AND OFF SOUTH GUJARAT & DAMAN AND DIU COASTS. IT IS LIKELY TO INCREASE
	BECOMING GALE WINDS SPEED REACHING 155-165 KMPH

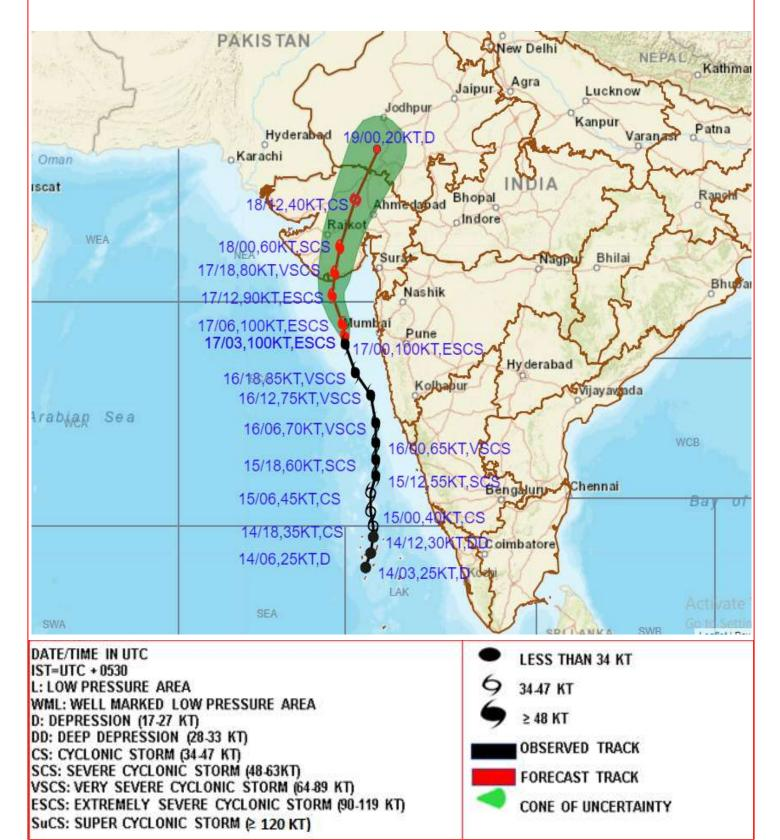
GUSTING TO 185 KMPH ALONG & OFF GUJARAT COAST (AMRELI, BHAVNAGAR) JUNAGARH, GIR SOMNATH AND 120 - 140 KMPH GUSTING TO 165 KMPH OVER BHARUCH, ANAND, SOUTH AHMEDABAD, BOTAD, 90 -100 KMPH GUSTING TO 120 KMPH OVER DEVBHOOMI DWARKA, JAMNAGAR, PORBANDAR, RAJKOT, MORBI, KHEDA DISTRICTS OF GUJARAT FROM TONIGHT TILL 18<sup>TH</sup> EARLY MORNING. GALE WINDS SPEED REACHING 80-90 KMPH GUSTING TO 100 KMPH LIKELY TO PREVAIL ALONG & OFF DADRA, NAGAR HAVELI, DAMAN, VALSAD, NAVSARI, SURAT, SURENDRANAGAR, DISTRICTS FROM 17<sup>TH</sup> EVENING TILL 18<sup>TH</sup> MORNING.





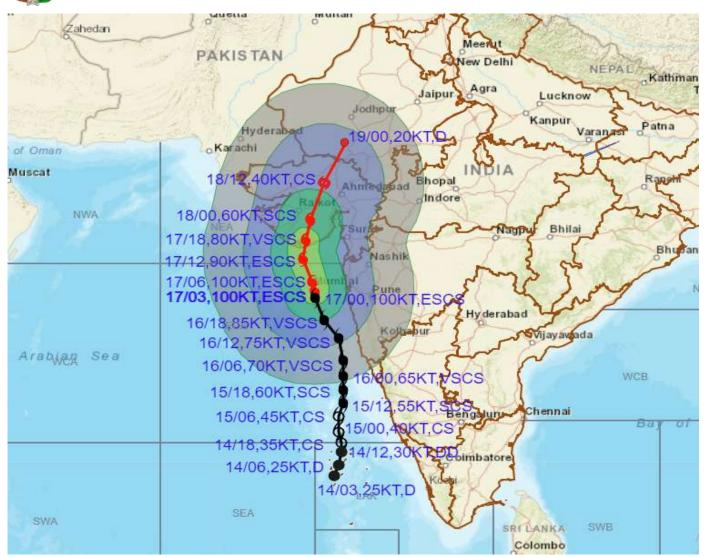


### OBSERVED AND FORECAST TRACK ALONGWITH CONE OF UNCERTAINTY OF EXTREMELY SEVERE CYCLONIC STORM "TAUKTAE" OVER EASTCENTRAL ARABIAN SEA BASED ON 0300 UTC OF 17<sup>TH</sup> MAY, 2021





## OBSERVED AND FORECAST TRACK ALONGWITH CONE OF UNCERTAINTY OF EXTREMELY SEVERE CYCLONIC STORM "TAUKTAE" OVER EASTCENTRAL ARABIAN SEA BASED ON 0300 UTC OF 17<sup>TH</sup> MAY, 2021



DATE/TIME IN UTC IST=UTC + 0530

L: LOW PRESSURE AREA

WML: WELL MARKED LOW PRESSURE AREA

D: DEPRESSION (17-27 KT)

DD: DEEP DEPRESSION (28-33 KT) CS: CYCLONIC STORM (34-47 KT)

SCS: SEVERE CYCLONIC STORM (48-63KT)

VSCS: VERY SEVERE CYCLONIC STORM (64-89 KT)

ESCS: EXTREMELY SEVERE CYCLONIC STORM (90-119 KT)

SuCS: SUPER CYCLONIC STORM (≥ 120 KT)

LESS THAN 34 KT

34.47 KT

≥ 48 KT

OBSERVED TRACK

FORECAST TRACK
CONE OF UNCERTAINTY

AREA OF MAXIMUM SUSTAINED WIND SPEED:

28-33 KT (52-61 KMPH)

34.49 KT (62.91 KMPH)

50-63 KT (92-117 KMPH)

≥ 64 KT (≥118 KMPH)

#### IMPACT OVER THE SEA

MSW (knot/kmph)	Impact	Action
28-33 (52-61)	Very rough seas	Total suspension of fishing operations
34-49 (62-91)	High to very high seas	Total suspension of fishing operations
50-63 (92-117)	Very high seas	Total suspension of fishing operations
≥ 64 (≥118)	Phenomenal	Total suspension of fishing operations

